Peduchon city Tagalo Disaster-resilient city

Sale and bas

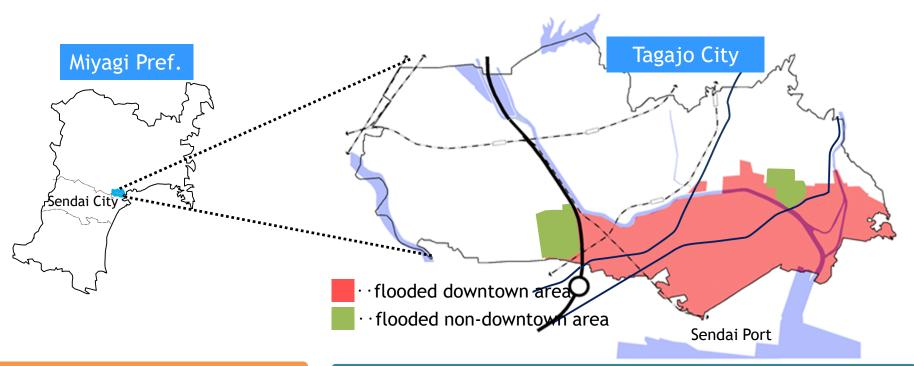
44

~APRU-IRIDeS summer Tagajo City, Miyagi Wed, July 19, 2017



Damage by "the Great East Japan Earthquake & Tsunami"





Takajo City

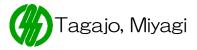
Location: 12km from downtown Sendai
Population: 62,000
Area: 19.69 km²
Density: approx. 3,100/km² top in Tohoku area
Traffic: 76,000cars ⁄ day

Damage

- ◆Max. seismic intensity: 5+
- ◆Flooded area: $662ha(1/3 \text{ of the city}) \rightarrow 90\%$ downtown

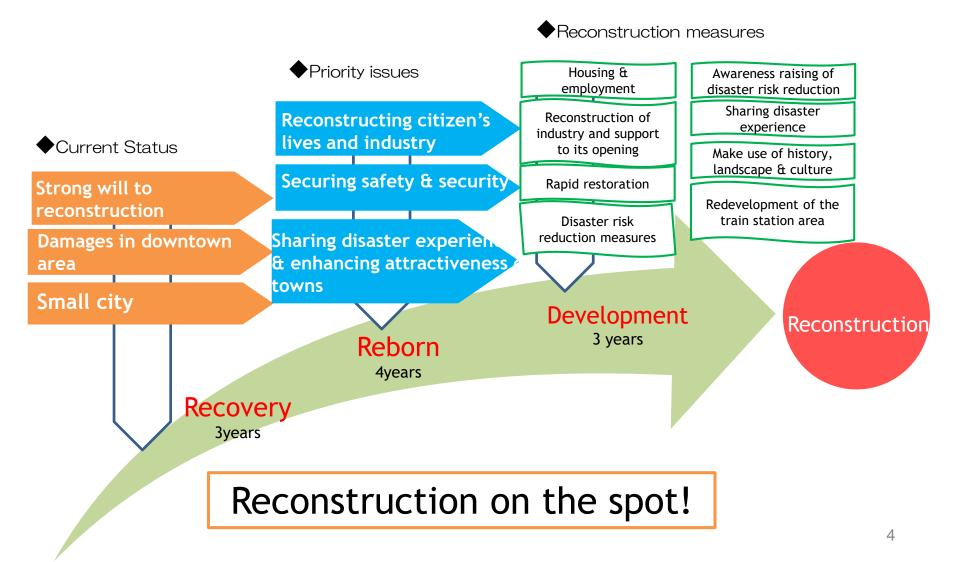
◆Max. height of flood: 4.6m

- ♦Number of Deaths: 188 (citizen 97, non-citizen 91)
- Destroyed houses: over 11,000 (including full, half, partial)
- ◆Approx. 1,400 family have escaped to temporary housing
- ◆Approx. 8,500 cars were floated into the city
- ◆Volume of rubble : 353 kiloton



Towards reconstruction

Outline of reconstruction plans in Tagajo City





Towards disaster risk reduction city

Disaster damage

Disaster risks earthquake tsunami heavy rain

Experience/Lessons from the Great East Japan Earthquake and Tsunami

Minimizing damage : disaster risk reduction (DRR) !

Tagajo DRR city strategy

Declaration of DRR City

Tagajo city, which has a long history and tradition, was suffered from many natural disasters such as Jogan Earthquake in ancient times and 8.5 / 9.22 Heavy Rains in recent years.

The Great East Japan Earthquake caused devastating damage to the northeast region of Japan, making us feel how powerless we are in the face of Nature.

We cannot rule out the possibility of suffering from terrible disasters again like flood, typhoon, landslide, earthquake, tsunami and so on.

Therefore, in order to prepare for future disasters, we have to pass on to the next generation our experience and lessons obtained by surviving natural disasters.

We need to understand that each of us is an agent of town/city development, and to learn from the history based on the roles of self-help, mutual assistance, and support by public bodies, and the mutual collaboration. From such point of view, we will promote "Disaster Risk Reduction" to minimize damage not only as responsible individuals but also as cooperative citizens.

We will also make efforts to protect human lives as top priority, to prepare for disasters, to minimize damage, and to recover rapidly. Aiming to realize such city, we hereby declare "DRR city – Tagajo."

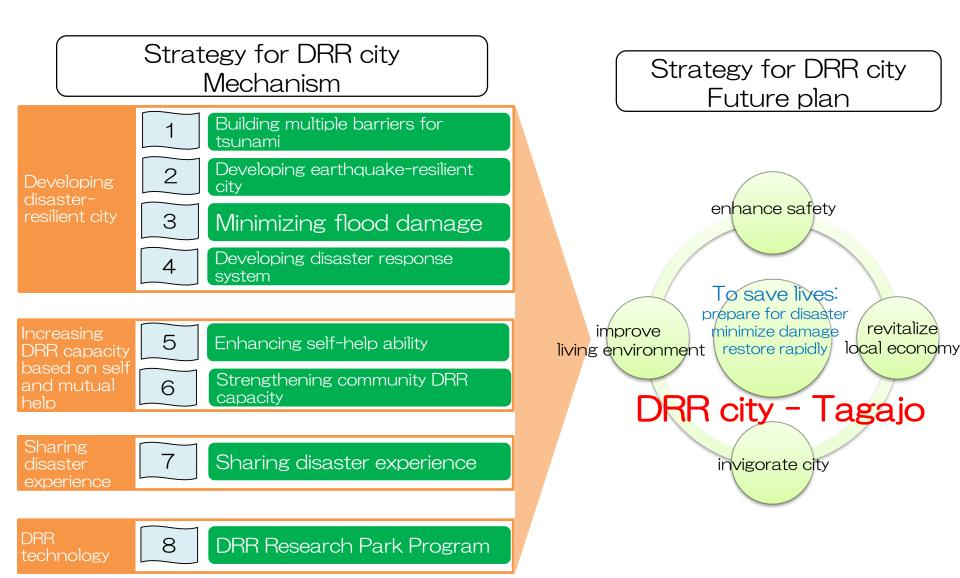
Nov. 28, 2013

Disaster-resilient City Disaster risk reduction city - TagajoJ





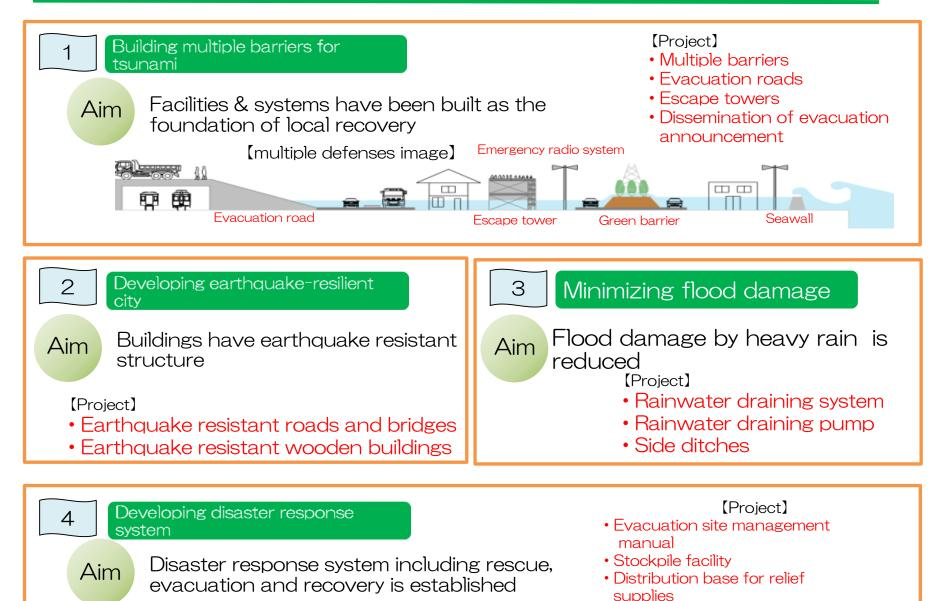
Tagajo DRR city strategy



(1,

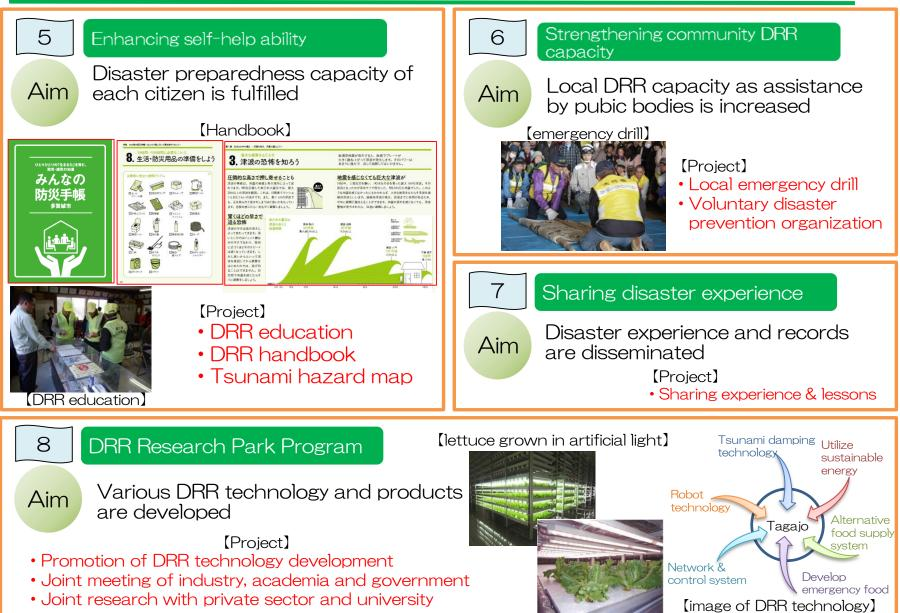
Tagajo DRR city strategy 2



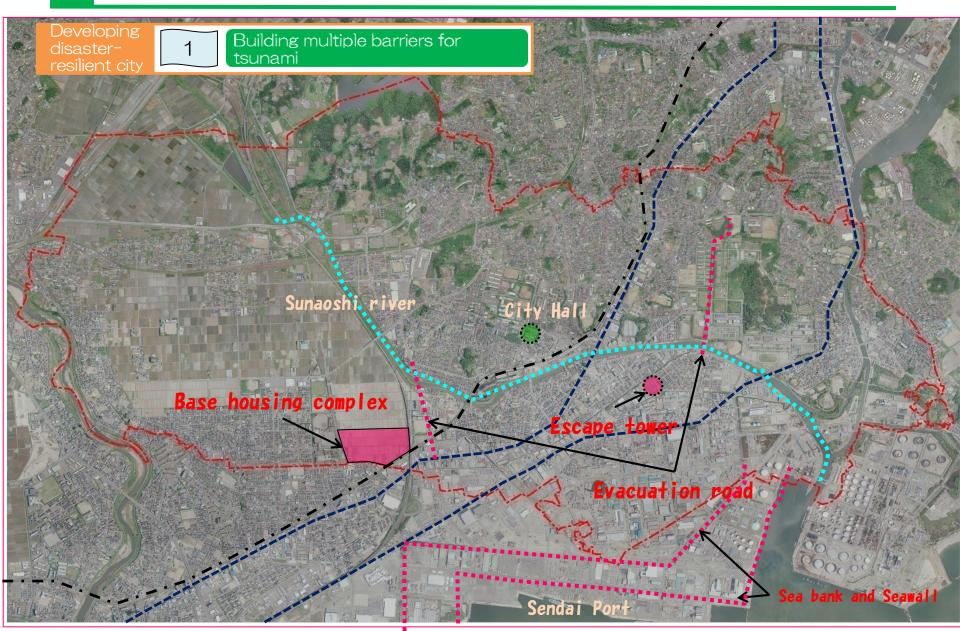




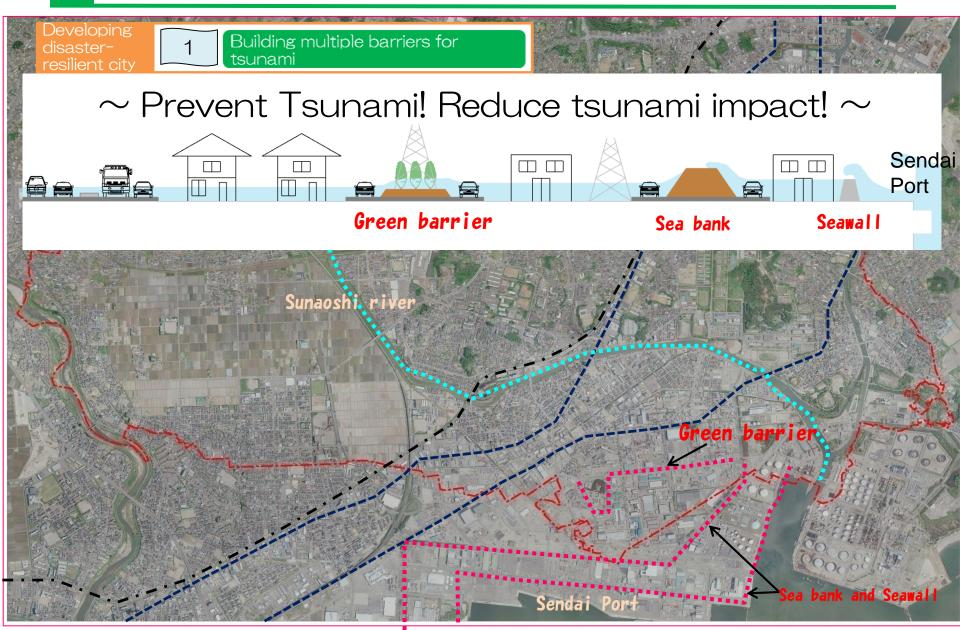
Tagajo DRR city strategy 3



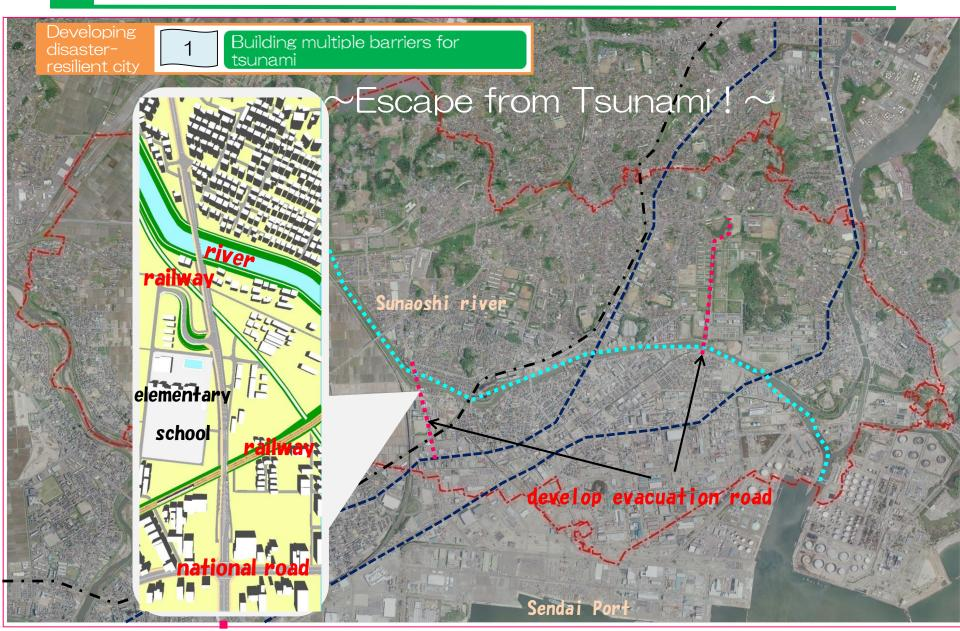














Developing Building multiple barriers for disastertsunami resilient city Escape from Tsunami ! Disaster public housing Started to move in in October 2014 Escape tower [Features of Sakuragi area]

Sendai

- •Pilotis structure on the first floor
- •Evacuation site & stockpile facility on the rooftop
- •Support facility for the elderly & child care facility (also used as meeting places)
- •Each second floor is connected by passageways to make meeting space



[Disaster public housing in Sakuragi area Before construction]



[Disaster public housing in Sakuragi area Oct. 20, 2014]

Features of Sakuragi area
Pilotis structure on the first floor
Evacuation site & stockpile facility on the rooftop

Support facility for the elderly & child care facility (also used as meeting places)
Each second floor is connected by passageways to make meeting space





İİ

[Facilities in disaster public housing in Sakuragi area]



Sakuragi childcare center



Facility for the elderly



[Facility in disaster public housing in Sakuragi area]





[Facility in disaster public housing in Sakuragi area]



Tsunami evacuation stairs(east and west end of each building)

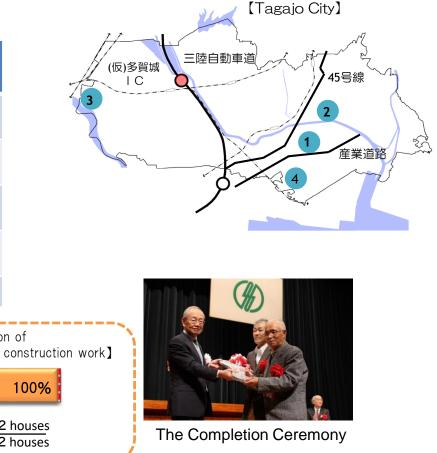


Public Housing

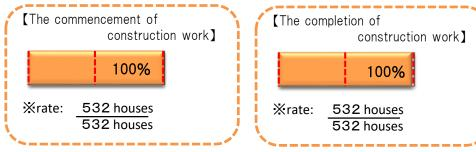
1)Areas:

4 districts (Sakuragi, Tsurugaya, Niida, Miyauchi) 2 Number of Houses: 532 houses

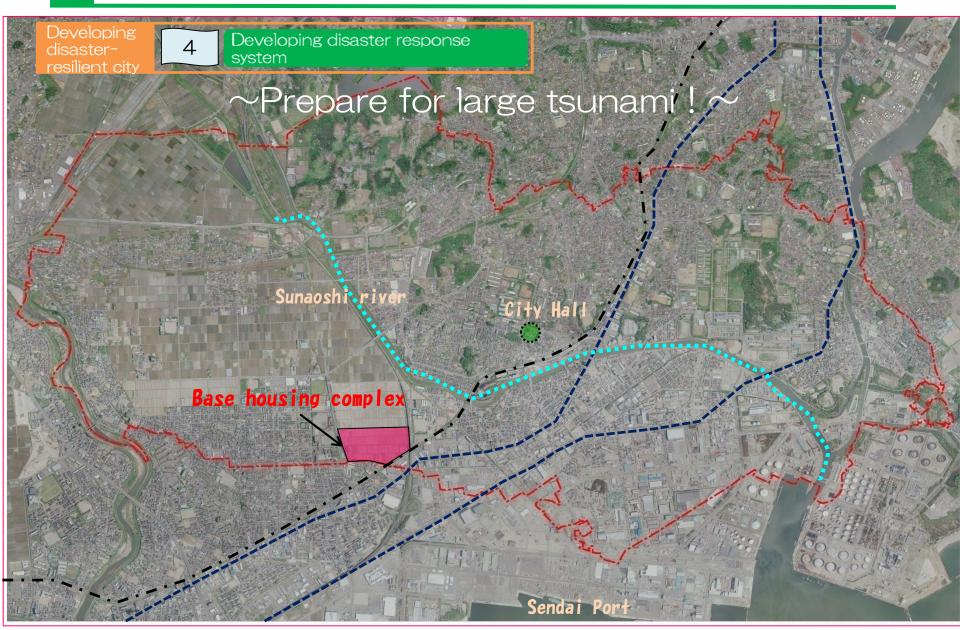
district **Operational Situation** houses (expenses) 160 Completed 1, Sakuragi (5.2 billion yen) 274 Completed 2, Tsurugaya (8.5 billion yen) 48 Completed 3, Niida (2 billion yen) 50 Completed 4, Miyauchi (1.9 billion yen) 532 Total



(December, 2016)









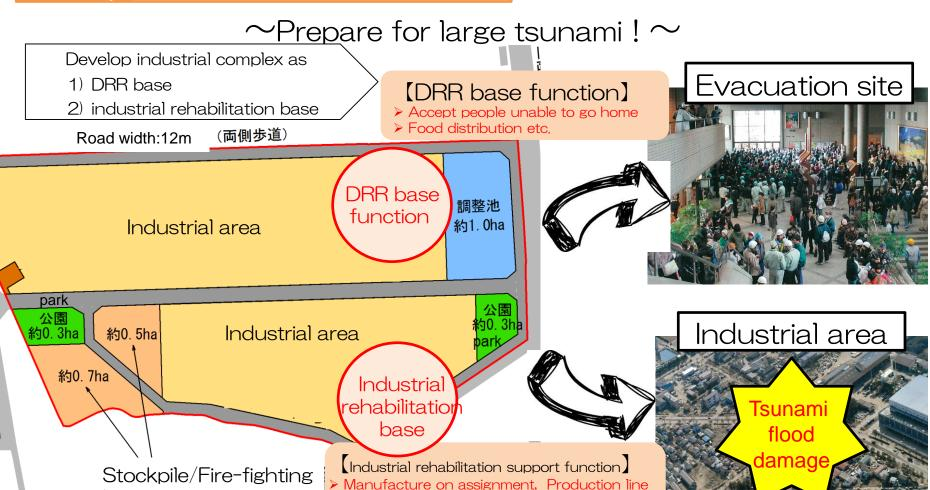
Developing disasterresilient city

4

base

JRHUE T





lending etc. > Technical proposal, Development of markets e Tagajo city post-tsunami reconstruction base project - perspective drawing -多賀城市津波復興拠点整備事業 イメージパース

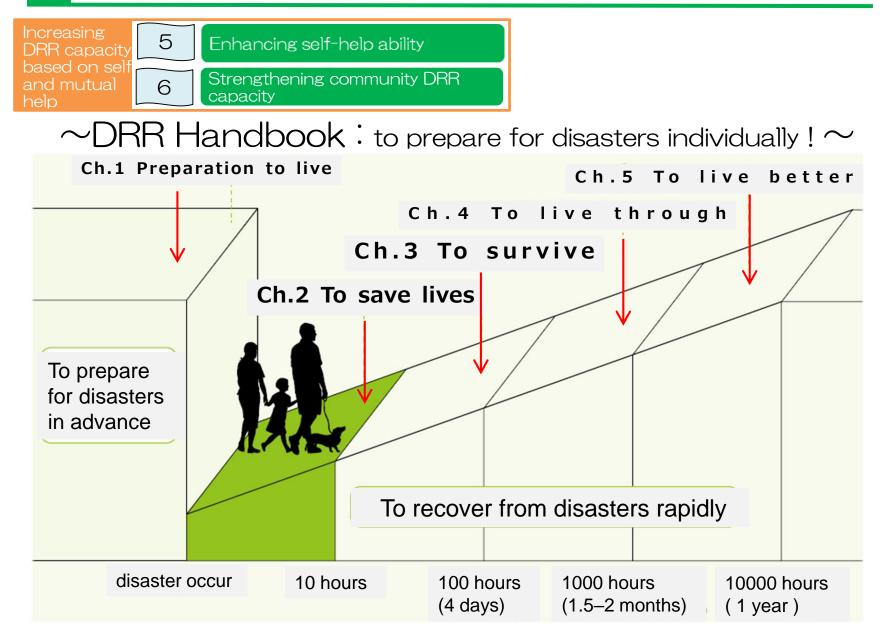


Efforts based on DRR strategy \bigcirc













 \sim DRR Handbook : to prepare for disasters individually ! \sim

Learn natural disaster threats and disaster preparedness in advance <u>Chapter 1. Preparation to live</u> DRR life manual for daily life

 \sim Know disasters and prepare for disasters \sim

Chapter 2. To save lives from disaster occurrence to 10 hours

 \sim Save lives from disasters \sim

Chapter 3. To survive from 10 hours to 100 hours

 \sim Survive severe living condition after a disaster strikes \sim

Chapter 4. To Live through from 100 hours to 1000 hours

 \sim Live through severe condition better \sim

Chapter 5. To live better from 1000 hours to 10,000 hours

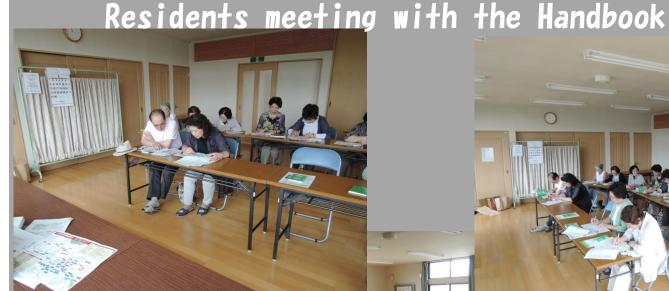
 \sim Livelihood rehabilitation \sim





Enhancing self-help ability Strengthening community DRR

\sim DRR Handbook : to prepare for disasters individually ! \sim

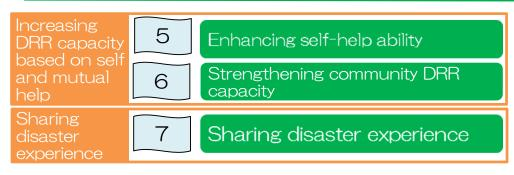








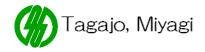


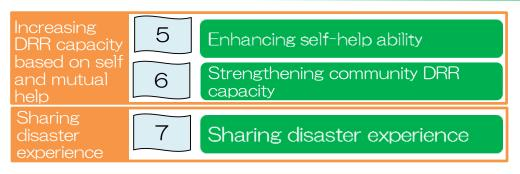


Tagajo "ken-bun-oku" ~ utilize, disseminate and pass on ! ~



- Digital database: collect and reserve the records from the Tsunami and organize them systematically
- \succ It is disclosed on the internet.
- Aiming to passing on records, experience and knowledge "to the next generation" without being forgotten.





Tagajo "ken-bun-oku" ~ utilize, disseminate and pass on ! ~



Ken: What you saw and wrote down digital image, video, document



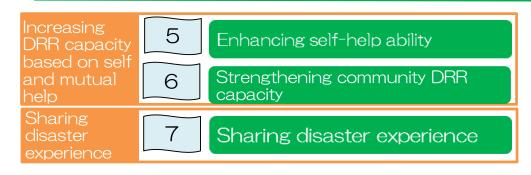
Bun: What you heard and want to talk experience story, opinion, knowledge



Oku: what you want to share and value pass lessons on to the next generation

Disaster risk reduction city - Tagajo





Tagaio "ken-bun-oku" ~ utilize, disseminate and pass on ! ~ 文字の大きさ 標準 大きく さらに大きく 史都・多賀城 防災・減災アーカイブス (一) えよう千年後の未来へ。 ⑦ たがじょう こがじょう見聞憶とは 震災前の防災・減災 震災直後の被災状況 震災直後の応急対応 震災後の復日・復興 千年先への伝承 \triangleright \triangleright あい、笑顔あふれる未来を NEWS 2014年03月27日 サイトを公開しました 夏災アーカイブス













術館計算

[Contents]

- Damage overview & emergency response
- Recovery and reconstruction from the disaster
- One story per person
- Damage caused by urban-type tsunami
- Reconstruction plan & project
- Efforts towards DRR city etc.

[Features]

- Video & photos over 20.000
- Experience stories, opinions & messages over 180
- Keywords, time information retrieval system

 \sim DRR measures \sim Comprehensive site with lots of guidance, hints, and ideas for DRR.



DRR technology

8

DRR Research Park Program

\sim New technology introduced after the Tsunami disaster \sim

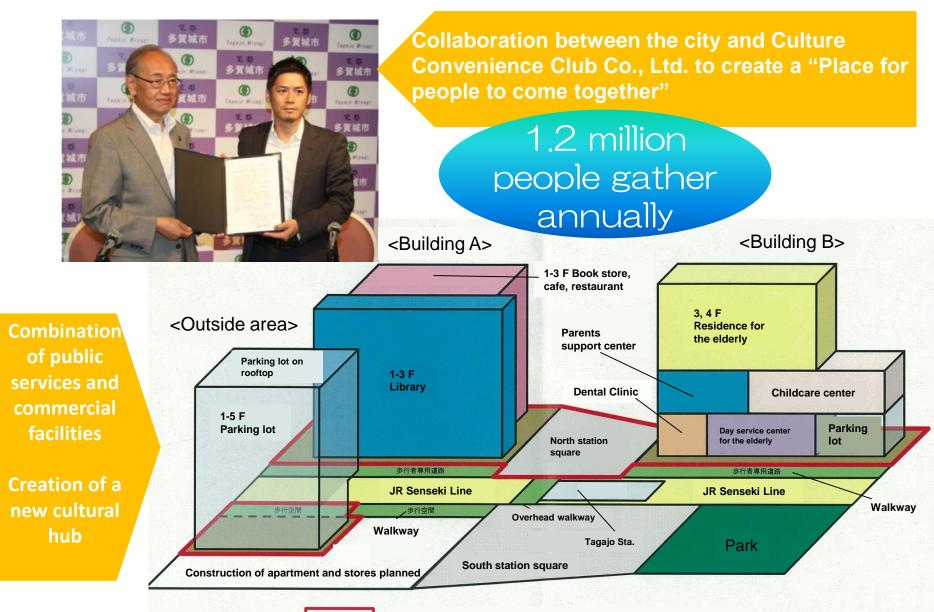
Most distributed foods were those with lots of carbohydrates \rightarrow concern about nutritional imbalance of children, pregnant women, etc



DRR measures

O Develop & produce emergency foods with high nutrition value & stockpiles for emergency

Creation of the best cultural hub in the Tohoku region



Tagajo Station north urban redevelopment area

Creation of the best cultural hub in the 🗭 signary Segmetric Segm







Features of Building B (4 floors)

(1st floor) Dental clinic

Day service center for the elderly

(2nd floor) Childcare center

Parents support center

 $(3^{rd} and 4^{th} floor)$ Residence for the elderly

Features of Building A (3 floors)

City library

- Tsutaya Books
- Restaurant

Cafe

Convenience store





Thank you for your attention We are steadily moving forward thanks to your support and cooperation We will be built back better as "DRR City-Tagajo"! We appreciate your continuous support